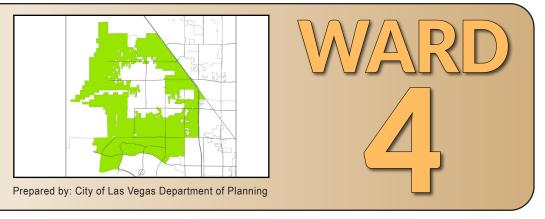


-4-

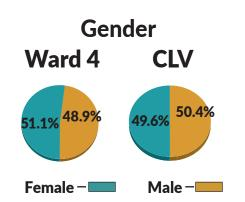
Data and information prepared by Richard Wassmuth, Statistical Analyst, Department of Planning.

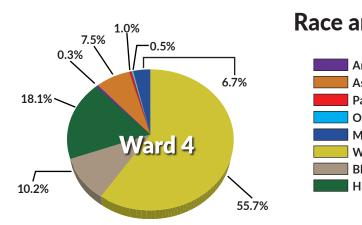
Image: constraint of the second se



Police Memorial Park is dedicated to police officers who have lost their lives in the line of duty. The park features a monument (pictured) and a rock with the names of the officers who lost their lives protecting the citizens of Las Vegas. Another park feature is a tree grove honoring those who have lost their lives to Amyotrophic Lateral Sclerosis (Lou Gehrig's Disease).

# COUNCIL WARD 4





CD-9416-02|24



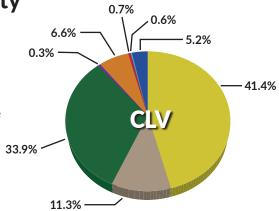
#### **Population\***



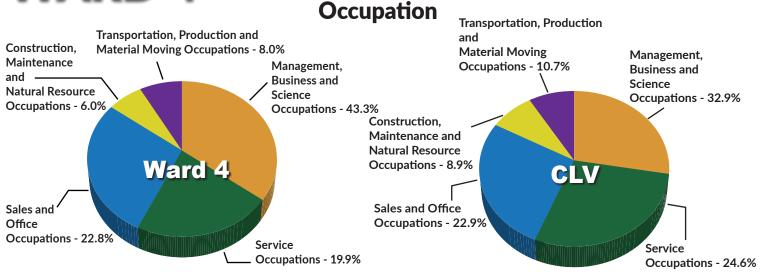
	WARD 4	CLV
Population	112,165	669,679
Dwelling Units	47,788	263,911
Households * AS OF 7/1 Source: City of Las	/23	250,293 t of Planning

## **Race and Ethnicity**

American Indian Asian Pacific Islander Other More Than One Race White Black Hispanic



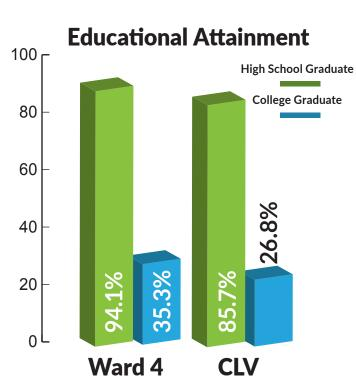




### Vehicles Available per Household

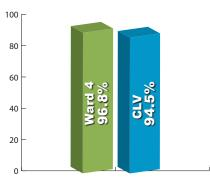


Age Ward 4 80 г CLV 70 60 50 40 15.2% 30 20 8% 8% %6 %6 4% 10 0 0 Less than 18 to 64 65 years 18 years years and over



## **Computers and Internet Use**

Households with a Computer



Households with a Broadband Internet Connection

